# 2020 HIGHLIGHTED **Of North Texas**



People all over the region walk and bike to get to work and school, access transit stops, run errands, visit friends and exercise. The use of shared-use paths (trails) help to reduce vehicle congestion on roadways, improve air quality, and enhance the health of residents across North Texas.



Source: Getty Images

Over 300 miles of regional trails are displayed on the map and highlighted due to their regional connectivity, proximity to major employment centers, and access to transit stops and schools. These highlighted trails travel through a wide variety of environments and numerous attractions along the way. In addition there are hundreds of miles of local trails located in cities throughout the region. Find one near you at: nctcog.org/bikeweb



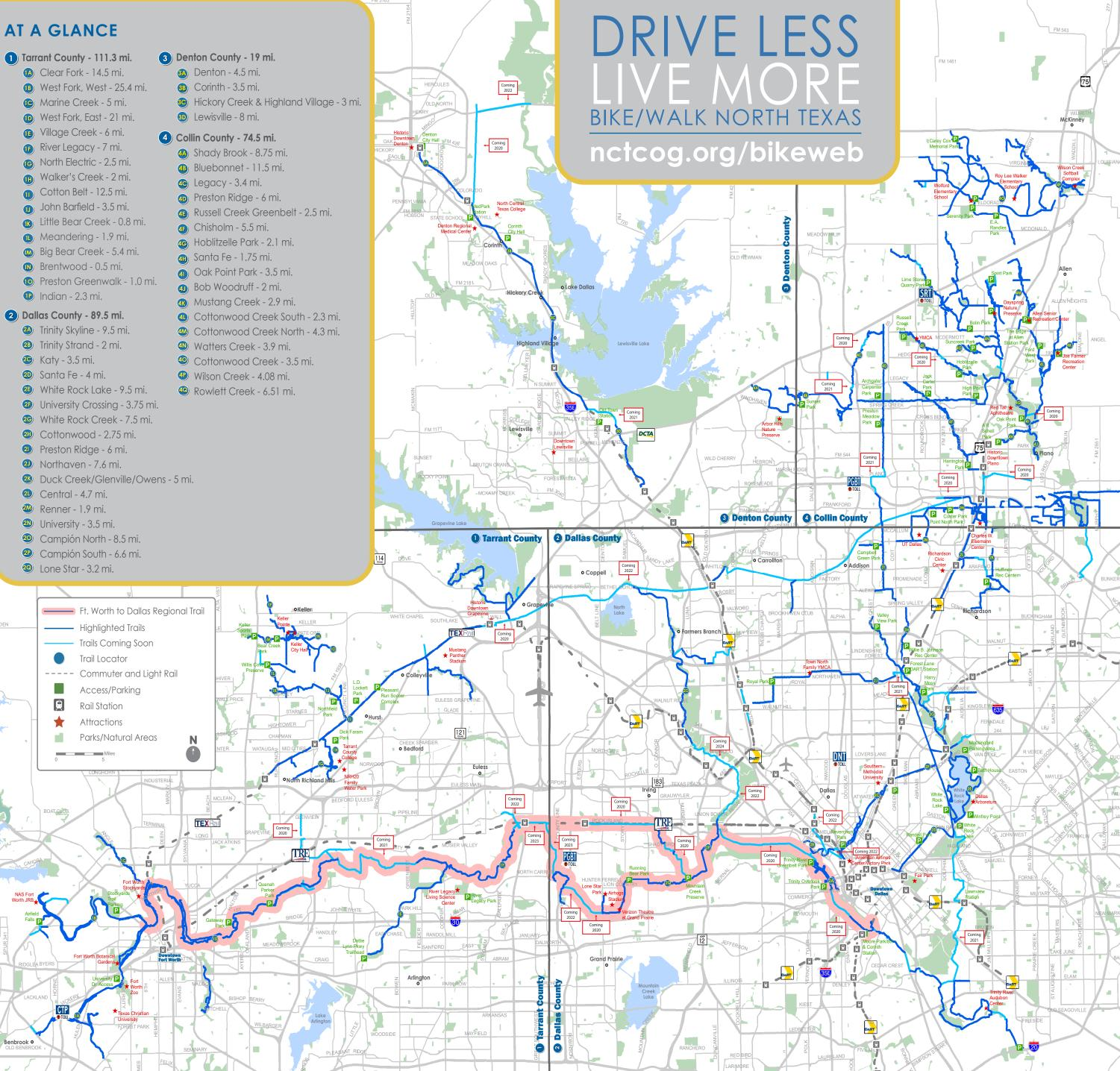
We encourage you to explore each of the highlighted trails to see for yourself how active transportation can benefit you in your daily life. For safety tips when bicycling in North Texas visit: LookOutTexans.org

🚺 Clear Fork - 14.5 mi. B West Fork, West - 25.4 mi.

- Brentwood 0.5 mi.

- 23 Trinity Strand 2 mi.









Parks-Trails, grapevinetexasusa.com/things-to-do/recreation/trails

#### Cities:

Arlington, Benbrook, Colleyville, Fort Worth, Grapevine, Hurst, Keller, North Richland Hills

### **Nearby Attractions:**

Downtown Fort Worth, Fort Worth Botanic Gardens, Fort Worth Zoo, Texas Christian University, Additional trailhead parking Stockyards, Historic Downtown Grapevine, Mustang-Panther Stadium, NRH2O Family Water Park, Pleasant Run Soccer Complex, Tarrant County College-Northeast Campus, Keller City Hall, Keller

Pointe, River Legacy Park, River Legacy Living Science Center Major Access Points: Oakmont Park, Airfield Falls, University Dr., Gateway Park, Stockyards Trail Parking, Quanah Parker Park, River Legacy Park. located on Dottie Lynn Pkwy., Dick Faram Park, L.D. Lockett Park, Northfield Park, Willis Cove Preserve,

Bear Creek Park, Keller Sports Park



An extensive network of off-street trails extends outward from central Dallas to cities throughout Dallas County. The trail network travels through a diverse range of urban neighborhoods, greenways and parks with connections to various Dallas Area Rapid Transit (DART) bus stops and light rail stations.

In Irving, the Campion Trail is a master-planned, 22-mile greenbelt along the Elm Fork and West Fork of the Trinity River. In southern Irving, the Campion Trail connects with the Trinity Skyline Trail in Dallas and the Lone Star Trail in Grand Prairie near Running Bear Park, extending west to Lone Star Park entertainment complex at Beltline Rd/ IH 30 which contains the Verizon Theatre, a horse racing track, and a minor league baseball stadium. Trails in northern Dallas provide access to several nearby communities including a vast network of trails and on-street bikeways across Richardson leading to destinations in southern Collin County.

More information about these trails can be found at: dallasparks. org, cor.net, cityofirving.org/1127/trails and grandfungp.com/ parks/trails.html

#### Cities:


Dallas, Grand Prairie, Irving, Richardson


#### Nearby Attractions:

Lone Star Park, Verizon Theatre at Grand Prairie, Airhogs Stadium, Northlake West Campus, Valley Ranch Public Library, Downtown Dallas, American Airlines Center/ Victory Park, Southern Methodist University, Fair Park, Dallas Arboretum

Sam Houston Trail Park, T.W. Richardson Grove Park, La Villita Park, Bird's Fort Trail Park, California Crossing Park, Mountain Creek Preserve, Running Bear Park, Campbell Green Park, Valley View Park, Willie B. Johnson Recreation Center, Forest Lane, Valley View Park, DART Stations, Harry S. Moss Park

**Major Access Points:** 





The Denton Branch Rail Trail travels 19 miles along the Denton County Transportation Authority (DCTA) A-train commuter rail line. The Rail Trail generally parallels IH 35E primarily in the right-ofway of the former Missouri-Kansas-Texas Railroad, extending from the Downtown Denton Transit Center on the north to the DCTA Hebron Station in Lewisville on the south.

The trail provides safe access for bicyclists and pedestrians to many destinations including schools, shopping centers, and residential areas. The trail also connects to commuter rail stations and the cities of Denton, Lake Dallas, Corinth, Hickory Creek, Highland Village, and Lewisville. More information can be found at: dcta.net/service-overview/a-train-rail-trail

#### **Nearby Attractions:** Corinth, Denton, Hickory Creek, Historic Downtown Denton, Highland Village, Lake Dallas, Lewisville **Major Access Points:**

VISIT

Denton City Hall, MedPark Transit Station, Corinth City Hall, Old Town Station

Cities:






#### For more information:

P.O. Box 5888, Arlington, TX 76005 | 817-695-9240 nctcog.org/BikePed LookOutTexans.org facebook.com/nctcogTRANS twitter.com/nctcogTRANS youtube.com/nctcogTRANS



For the latest maps and other trail information visit nctcog.org/bikeweb and the various websites hosted by cities, counties, and bicycle clubs throughout our region.



VISIT nctcog.org/bikeweb

for local trails websites & our Trail of the Month video series

Denton Regional Medical Center, North Central Texas College, Downtown Lewisville

## **4** Collin County


plano.gov/trails, cityofallen.org/trails, mckinneytexas.org/trails and friscotexas.gov/582/Trails

#### Cities: Allen, Frisco, McKinney, Plano

**Nearby Attractions:** Arbor Hills Nature Preserve, YMCA, Oak Point Amphitheater, Historic Downtown Plano, Wolford Elementary School, Roy Lee Walker Elementary School, Wilson Creek Softball Complex, Dayspring Nature Preserve, Allen Senior **Recreation Center, Joe Farmer** Recreation Center

## Major Access Points:

Sunset Park, Archgate/Carpenter Park, Russell Creek Park, Hoblitzelle Park, Preston Meadow Park, Jack Carter Park, High Point Park, Oak Point Park, A R Schell Park, Harrington Park, Bonnie Wenk, Towne Lake, Gabe Nesbitt Community Park, Al Ruschhaupt Soccer Complex, E.A. Randles Park, Lime Stone Quarry Park, Bolin Park, Spirit Park, Suncreek Park, The Edge at Allen Station Park, Ford Park West



#### (5) Fort Worth to Dallas Regional Trail

The Fort Worth to Dallas Regional Trail is currently in various stages of engineering design Grand Prairie, and Irving to Downtown Dallas on the east.

Currently various sections of the trail are open in each of the cities and trail users can access numerous schools, employment centers, and Trinity Railway Express rail stations throughout the corridor. Construction of the remaining trail sections is anticipated to be fully complete by late 2023, resulting in a more than 53-mile continuous trail alignment connecting the five cities. The regional trail has been highlighted by area mayors as a resource and asset for economic development, tourism, and community health.

More information about the Regional Trail can be found at: nctcog.org/FWtoDALtrail



for our trails & on-street bikeways network interactive map

Combine your walking and bicycling commute with our regional transit options:



ridetrinitymetro.org/services/rider-services#bikeride



dcta.net/rider-info/passenger-info/bikes-and-transit/bring-your-bikes